


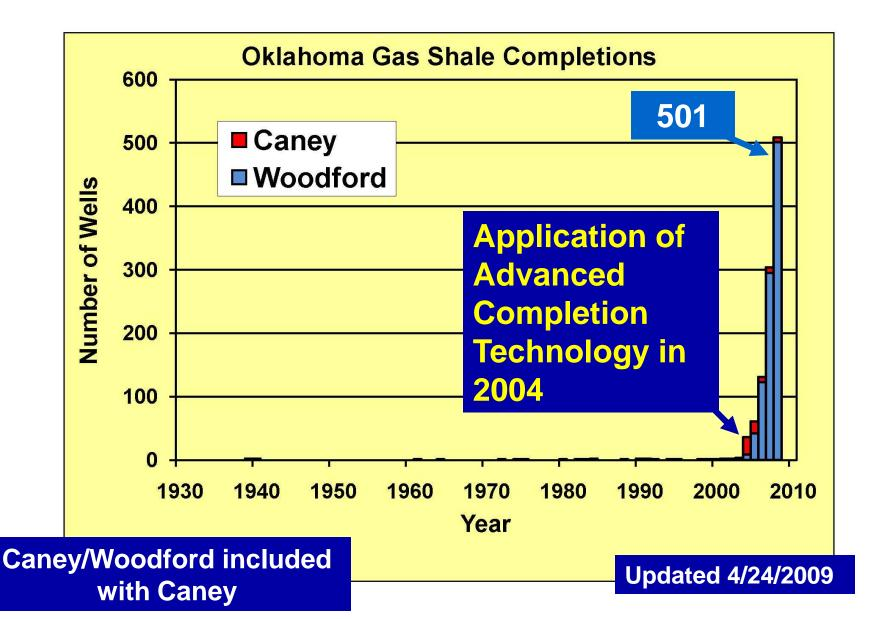
May 20, 2009

Woodford Gas-Shale Plays of Oklahoma



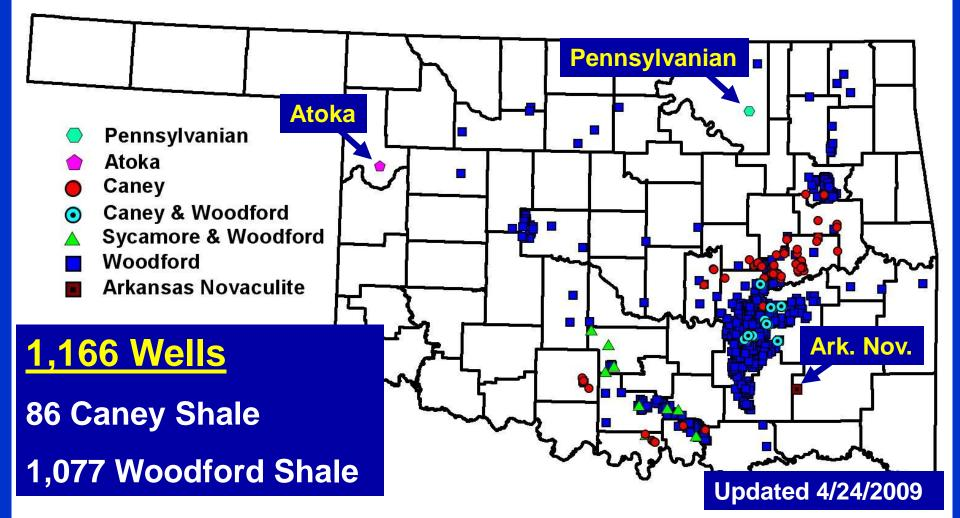
Brian J. Cardott Oklahoma Geological Survey

Oklahoma Shale-Gas Well History 1,092 Wells, 1939–2008

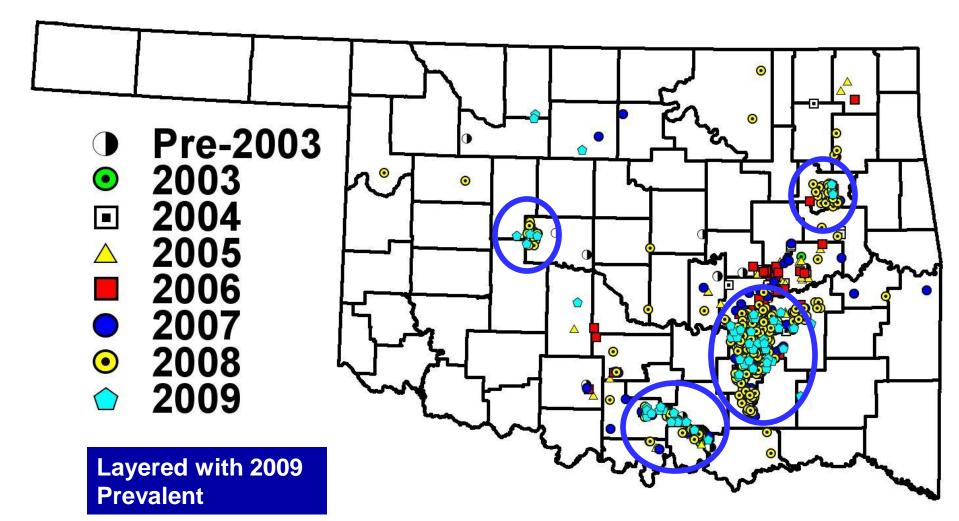


Oklahoma Gas-Shale Wells Completed 1939-2009

Oklahoma Gas Shale Completions (1939-2009)

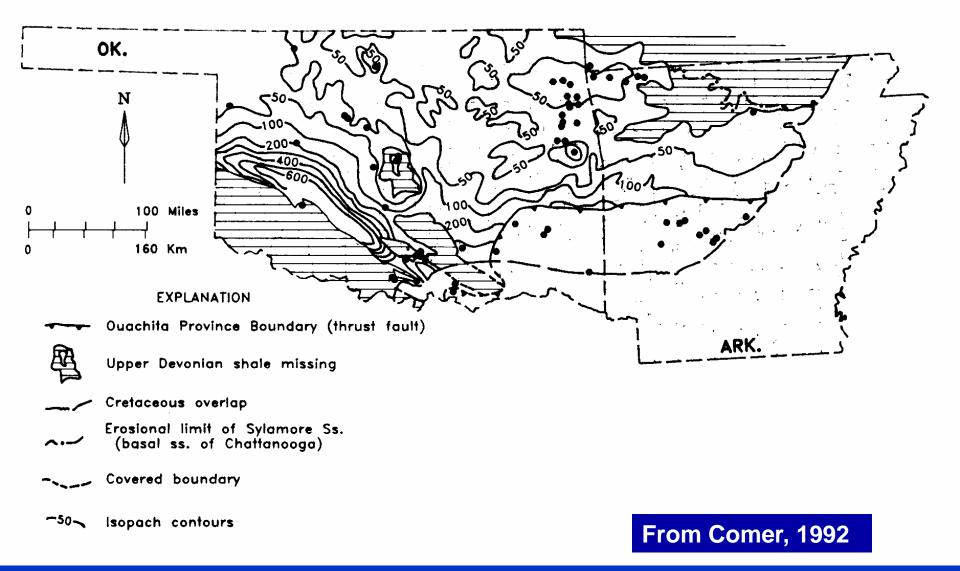


Oklahoma Gas-Shale Wells by Year (1939-2009)



Updated 4/24/2009

Isopach Map of Woodford Shale



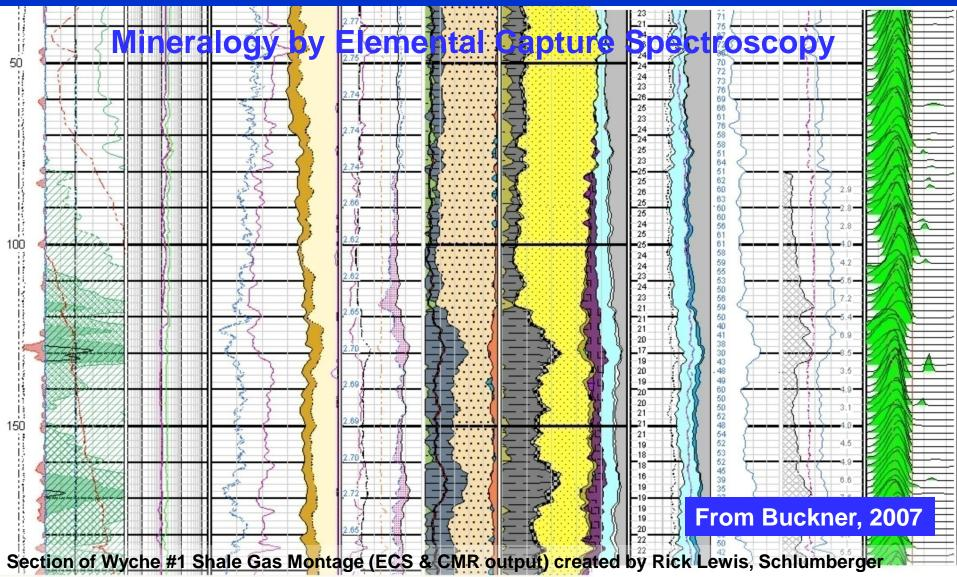
Woodford Mineralogy

[grab samples]	Α	В	С	D	Е
Quartz	63-68%	29-87%	30-60%	<mark>9-61%</mark>	27-53%
K-Feldspar	4%	0-2%	2-10%	2-42%	0-2%
Plagioclase	3%				1-4%
Calcite	10%		5-25%	0-7%	0-11%
Dolomite	6-9%	0-<u>5</u>6%	0-5%	0-10%	0-6%
Pyrite	5-7%	0-1%	0-5%	2-30%	1-13%
Total Clays	12-14%				
Illite		8-35%	<mark>2-</mark> 5%	7-<u>5</u>3%	13-40%
Illite/Smectite			2-20%		
Kaolinite		1-7%	2-5%	0-2%	0-5%
Chlorite			2-5%	0-40%	0-5%

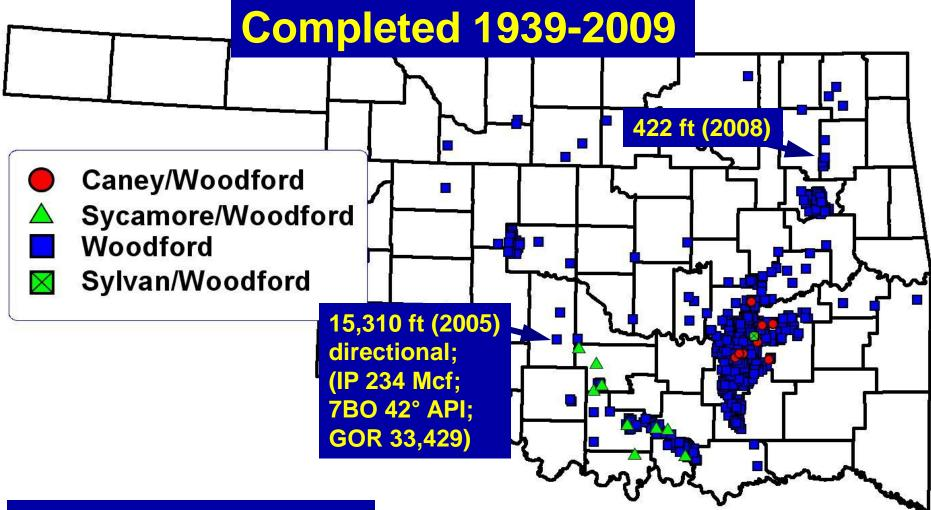
A. O'Brien & Slatt, 1990; B. Kirkland et al., 1992; C. Greiser, 2006; D. Branch, 2007; E. Abousleiman et al., 2008

Example of ECS & CMR Log Data, Woodford Shale

- Higher silica content in upper portion of Woodford (above 120 ft)
- Very high porosity (unlike that found under reservoir conditions)



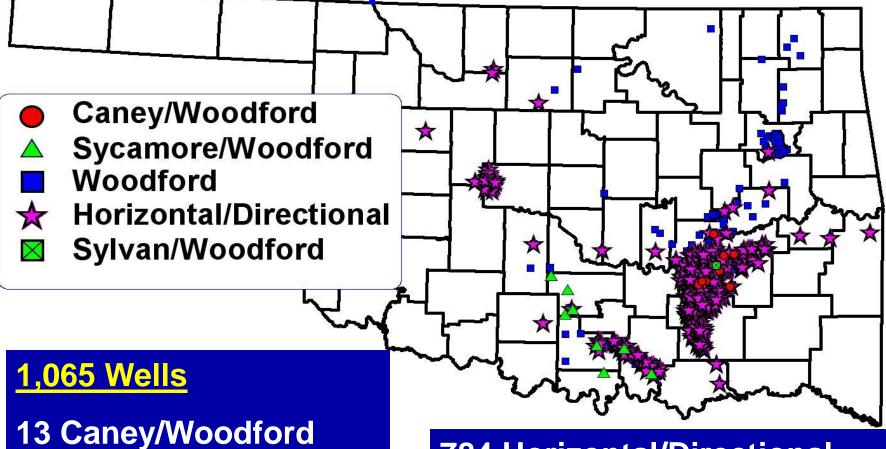
Woodford Gas-Shale Wells



1,090 Woodford Wells

Woodford Gas-Shale Wells

Completed 2003–2009



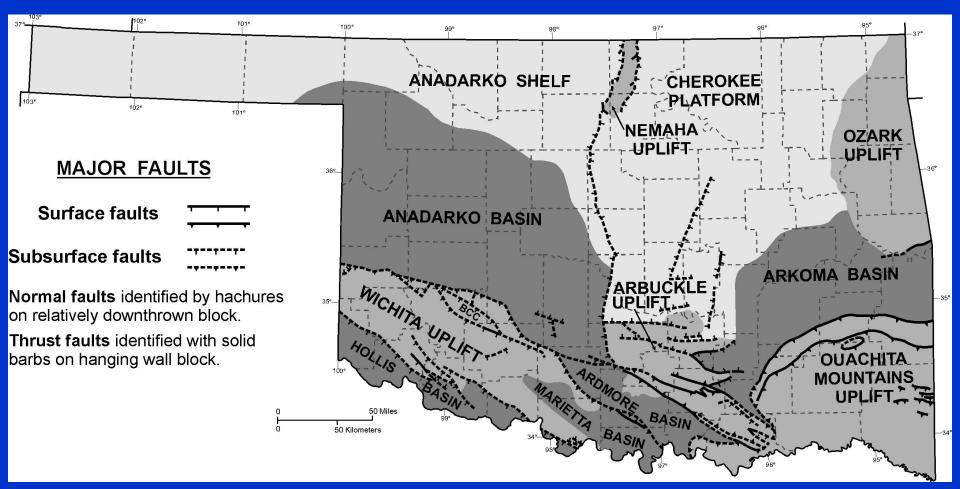
8 Sycamore/Woodford

259 Vertical Woodford

784 Horizontal/Directional Woodford (74%)

1 Sylvan/Woodford

Geologic Provinces of Oklahoma



Northcutt and Campbell, 1995

Woodford Gas-Shale Wells

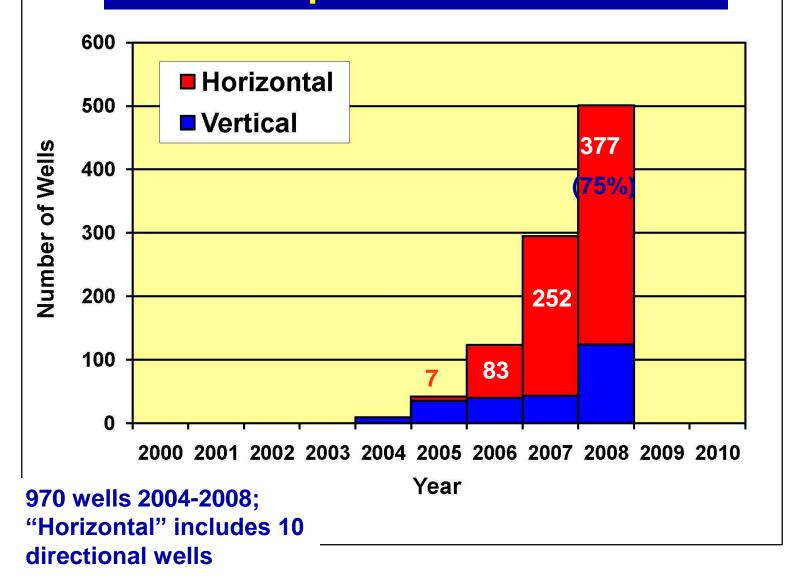
*

Completed 2003–2009

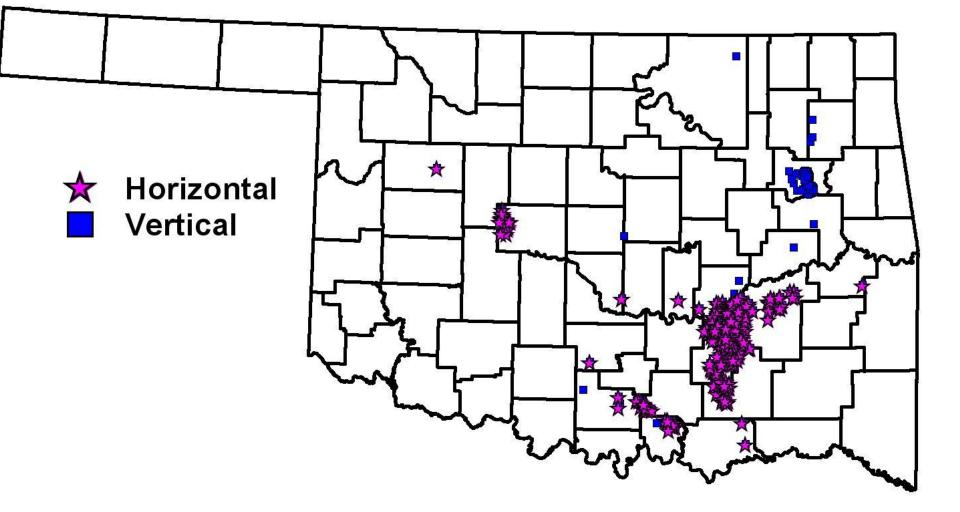
- Caney/Woodford Sycamore/Woodford Woodford \bigstar
 - Horizontal/Directional
 - Sylvan/Woodford

 \times

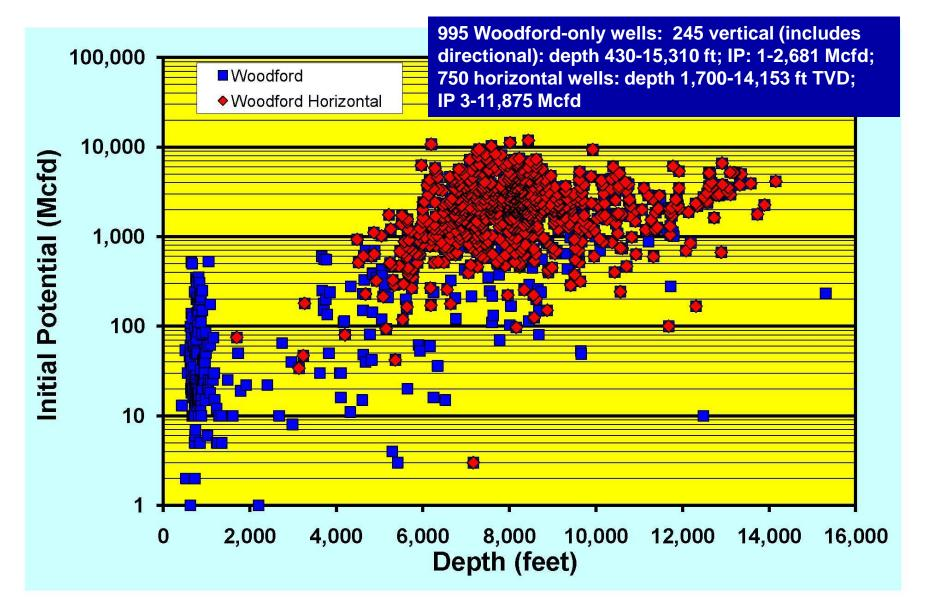
Woodford Shale-Only Wells Completed 2004-2008



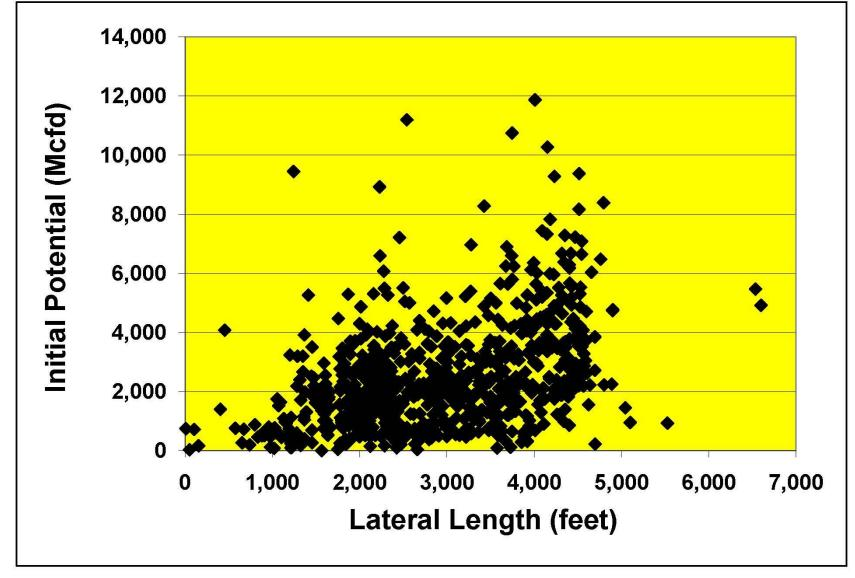
Woodford Shale-Only Wells Completed 2008



Woodford Shale Gas Wells, 2004-2009

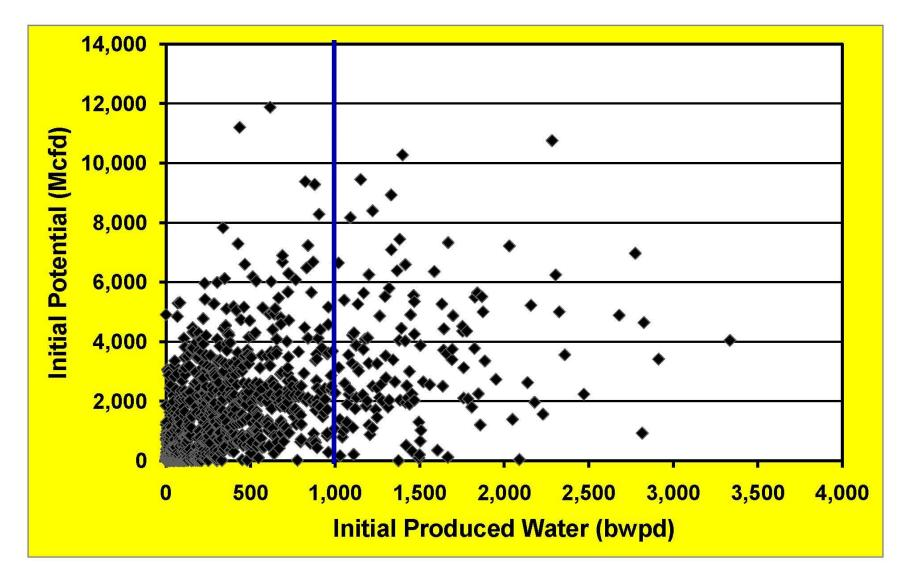


Woodford Shale Horizontal Wells



751 wells

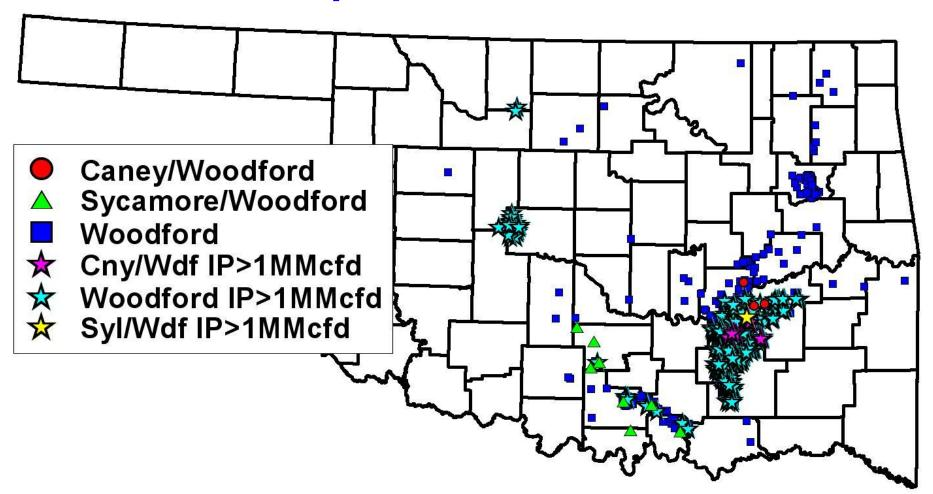
Woodford Shale Produced Water



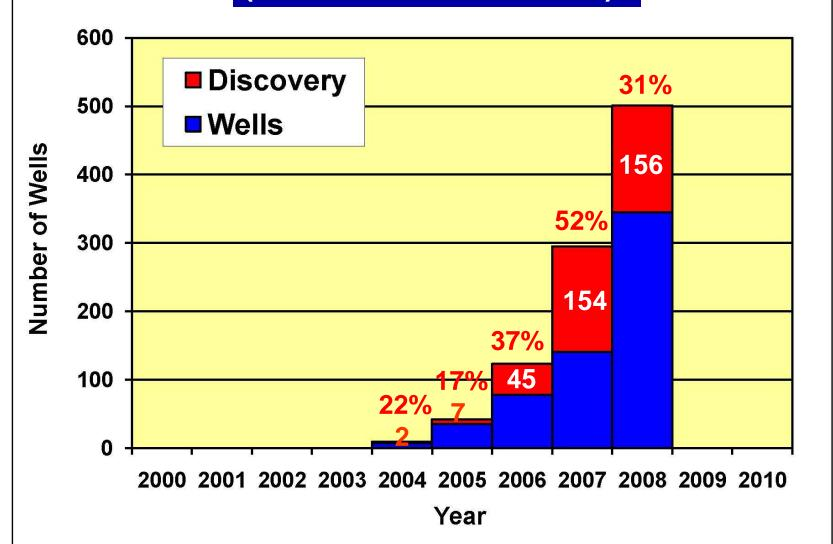
943 wells (excluding two wells, 11,644 & 16,338 bwpd)

Woodford IP >1 MMcfd

Completed 2004–2009



Woodford Shale Discovery Wells (New Field or Extension)



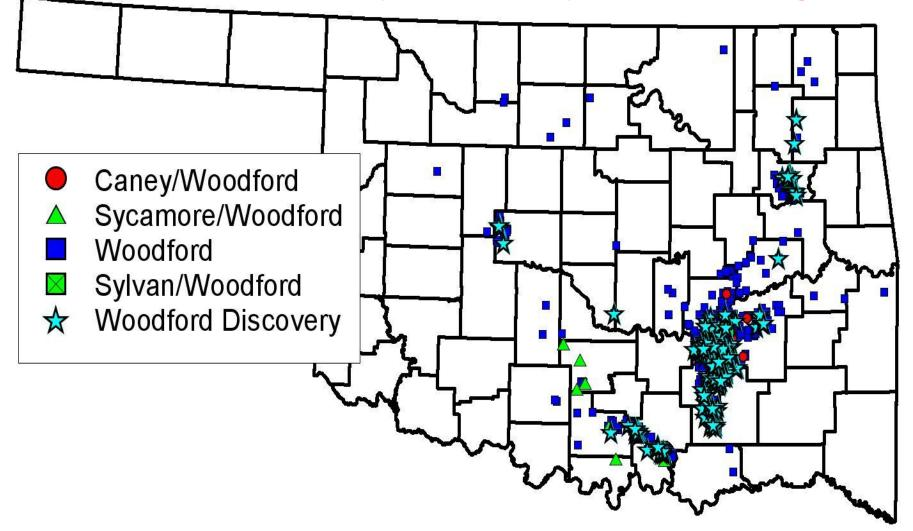
970 Woodford-only Wells

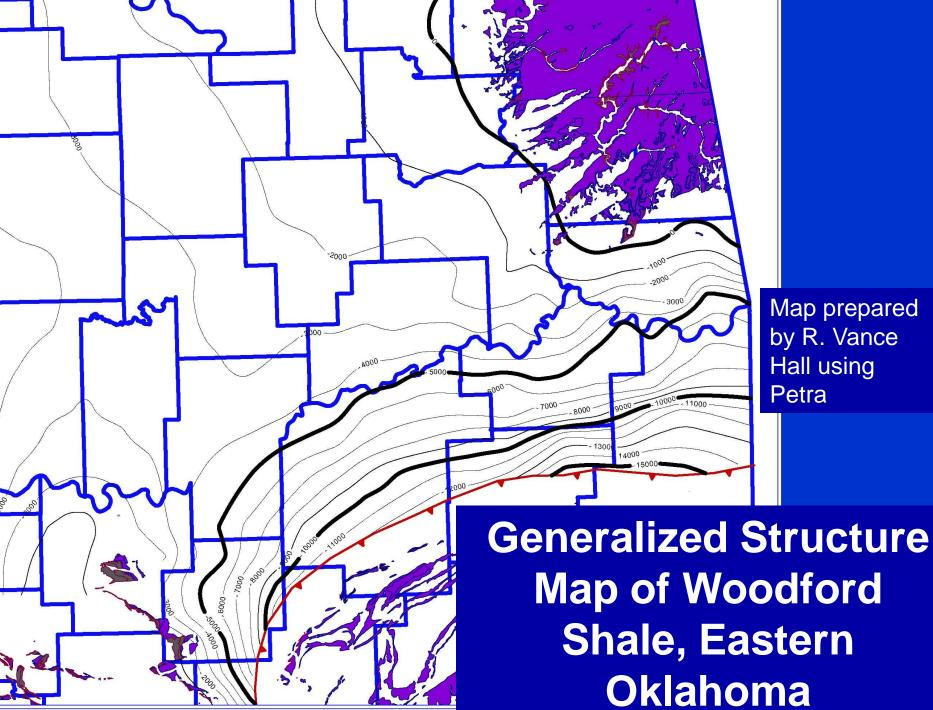
Updated 4/24/2009

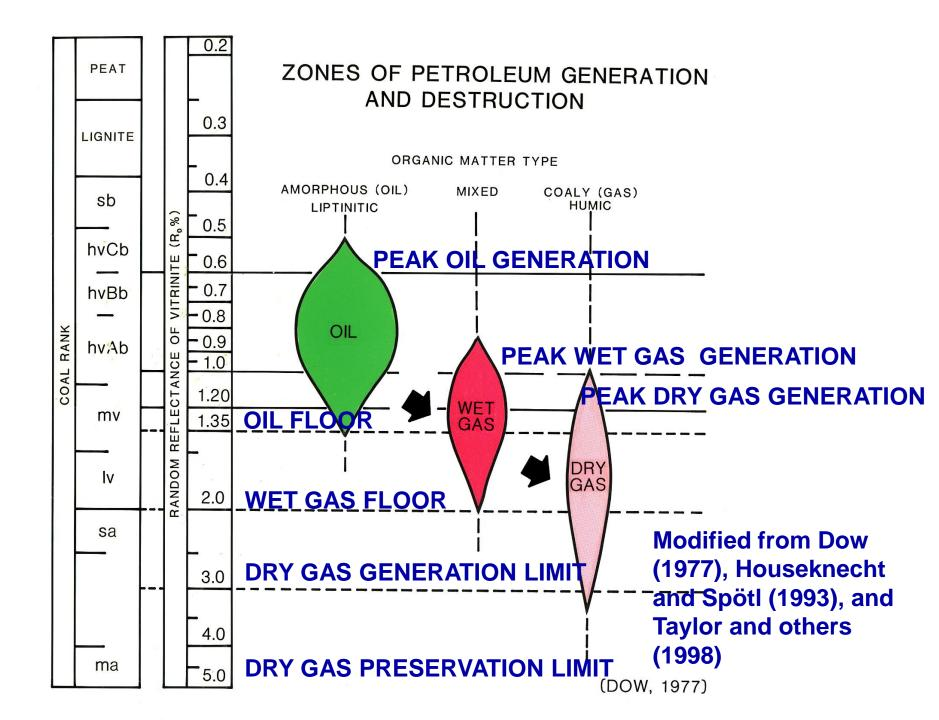
Woodford Shale Discovery Wells

Completed 2004–2008

156 Woodford-only discovery wells during 2008







Guidelines for the Barnett Shale (Based on Rock-Eval Pyrolysis) VRo Values <u>Maturity</u>

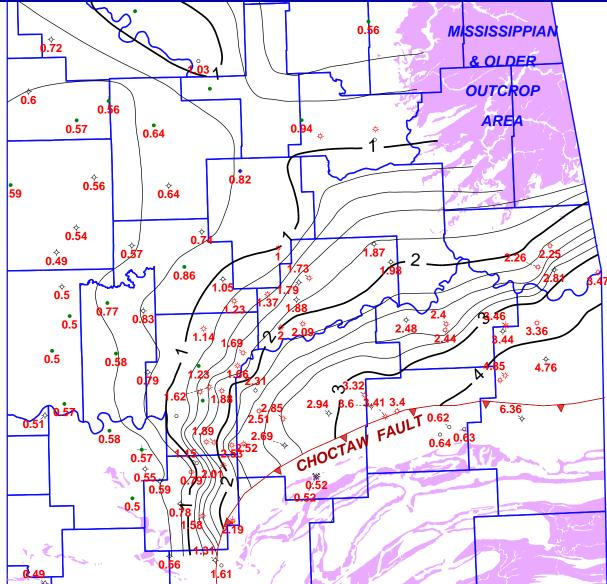
<0.55% 0.55-1.15%

1.15-1.40%

>1.40%

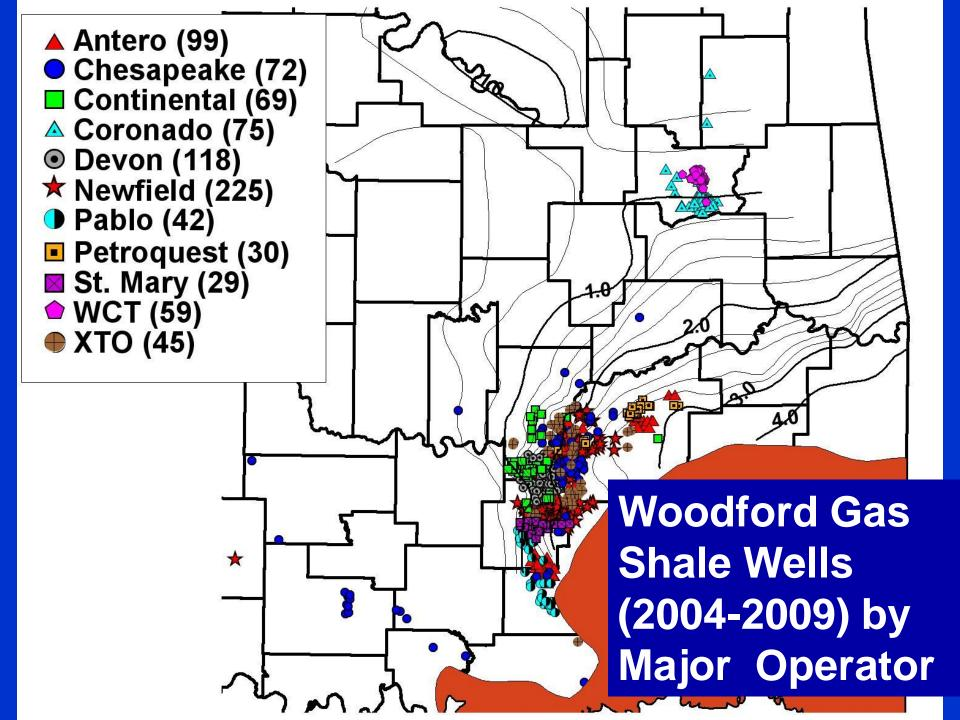
Immature Oil Window (peak oil at 0.90%VRo) Condensate-Wet-Gas Window **Dry-Gas Window** From Jarvie and others, 2005

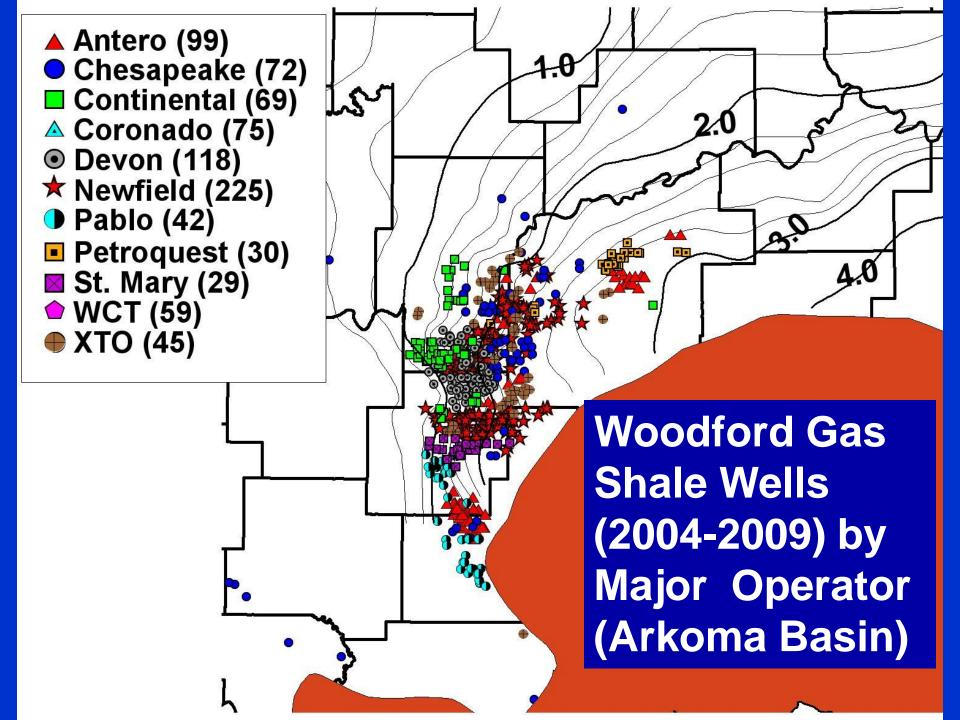
Isoreflectance Map of the Woodford Shale in Eastern Oklahoma

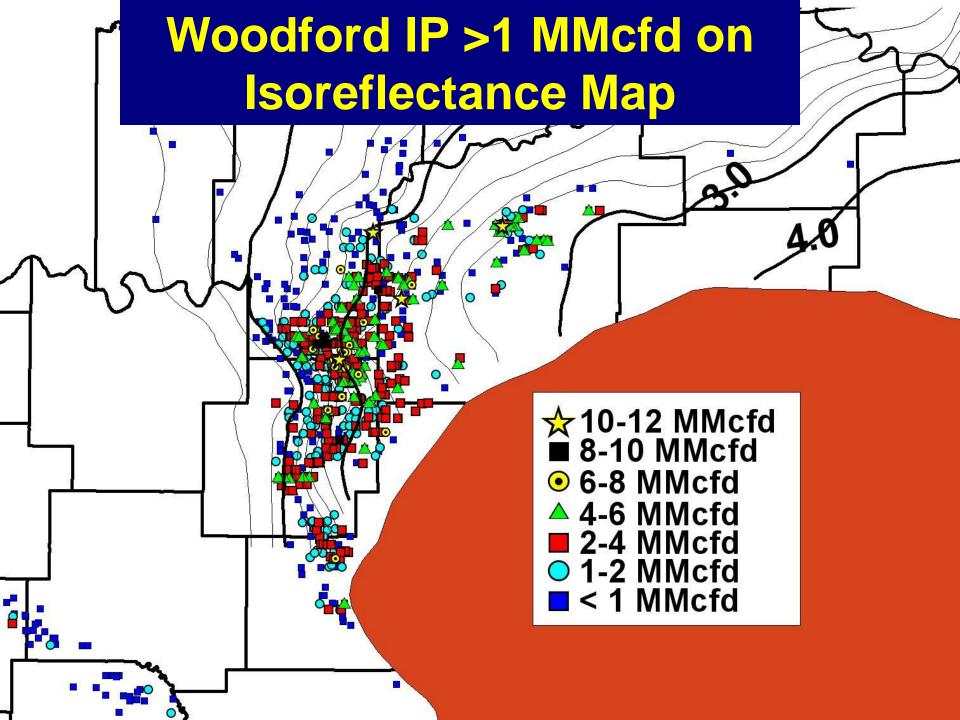


Map prepared by R. Vance Hall using Petra

Cardott, in preparation





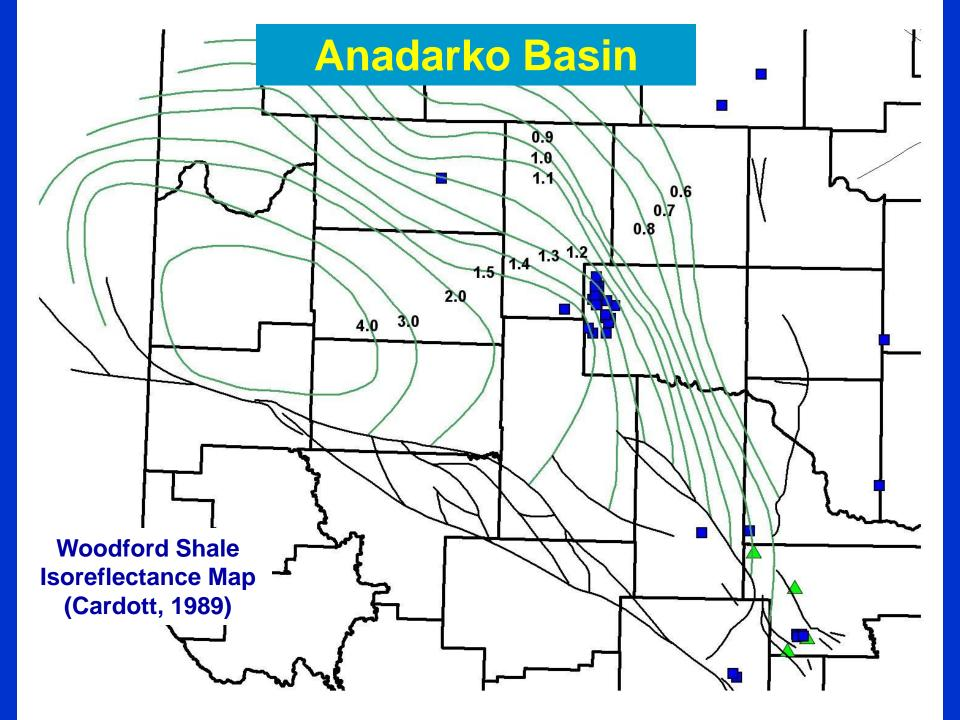


Woodford Gas-Shale Play is primarily in eastern Oklahoma (western Arkoma Basin) where the shale is:

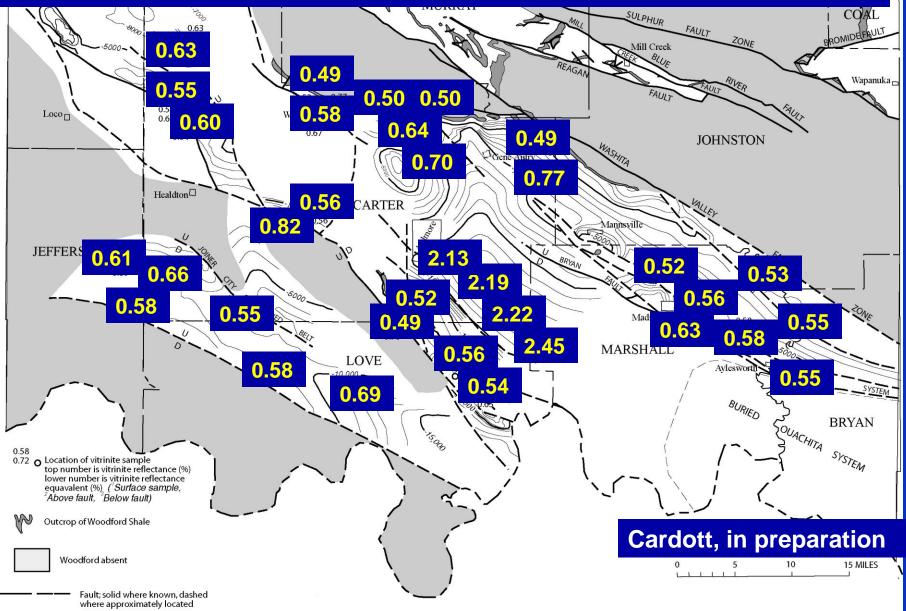
(1) in the gas window (pushing the lower thermal maturity limits to the west and upper thermal maturity limits to the east)

(2) greater than 100 ft thick

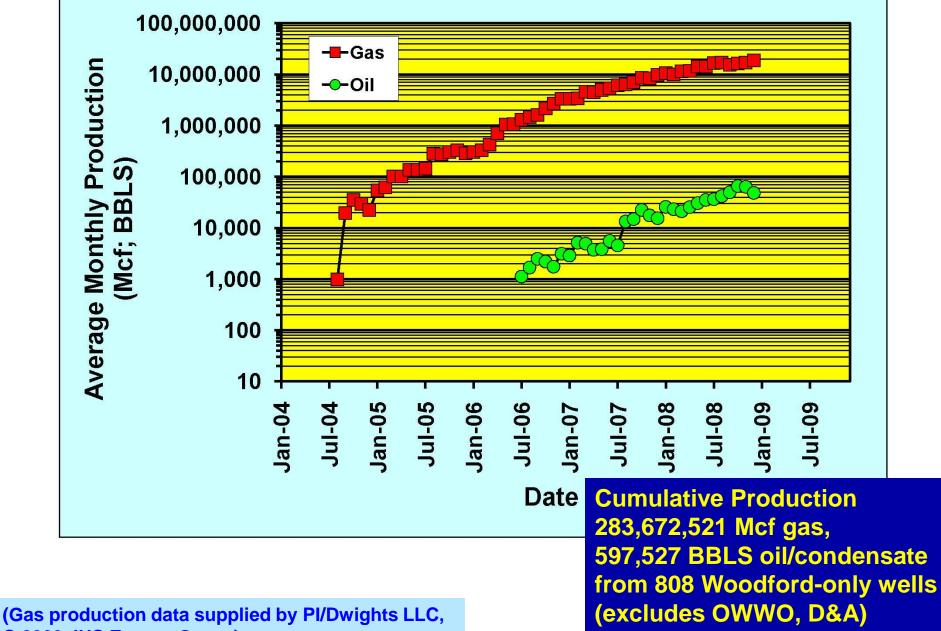
(3) relatively shallow (<12,000 ft)



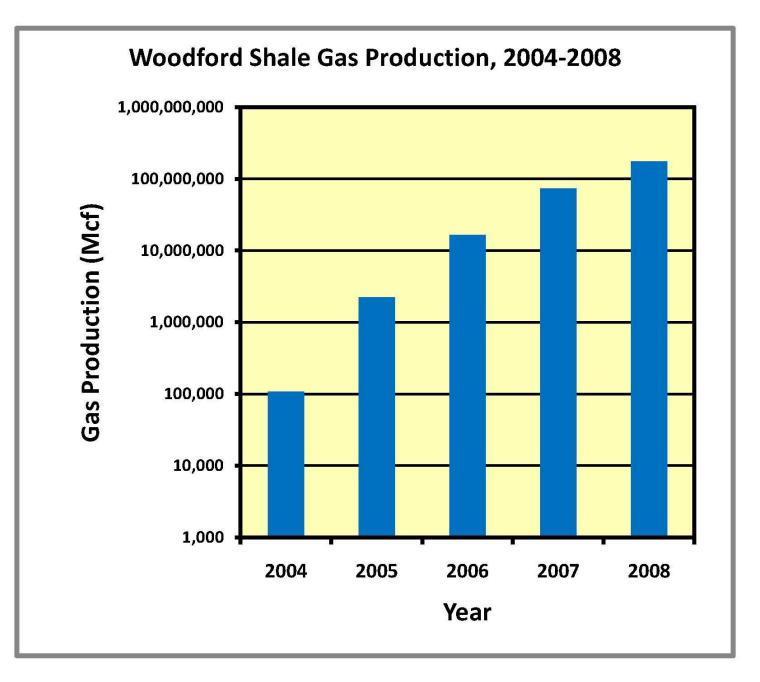
Structure and Vitrinite Reflectance of Woodford Shale, Southern Oklahoma

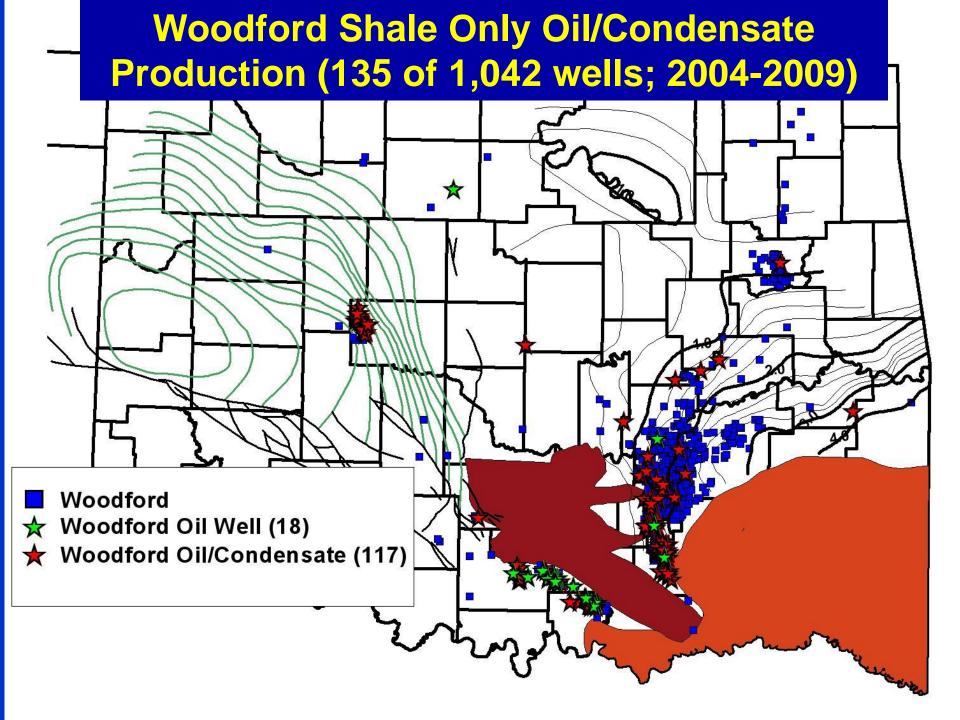


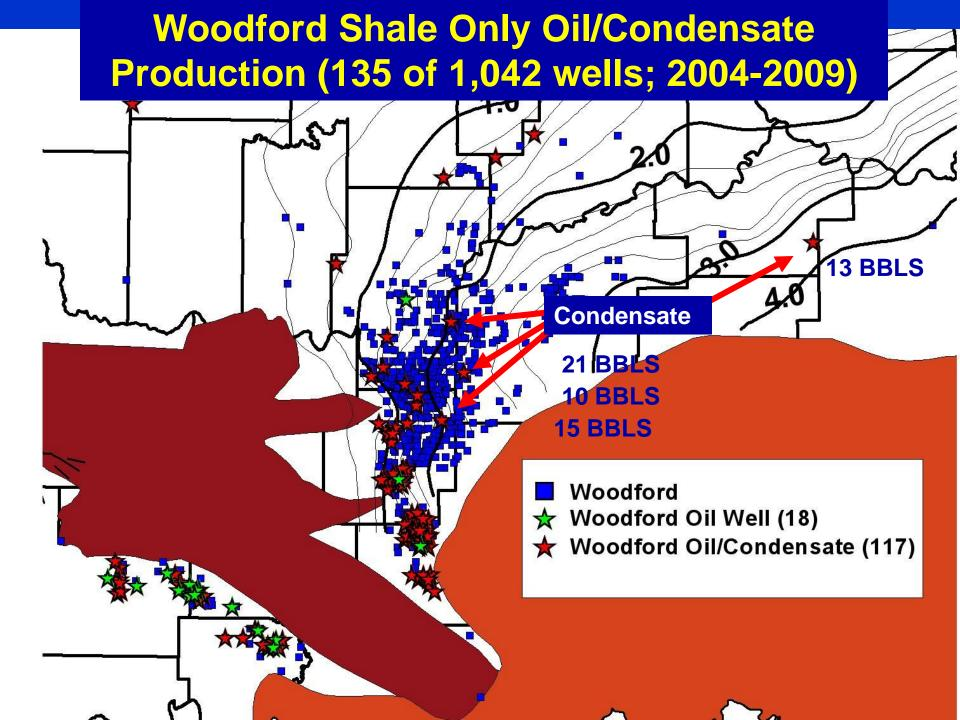
Woodford Shale Production (2004-2008 wells)

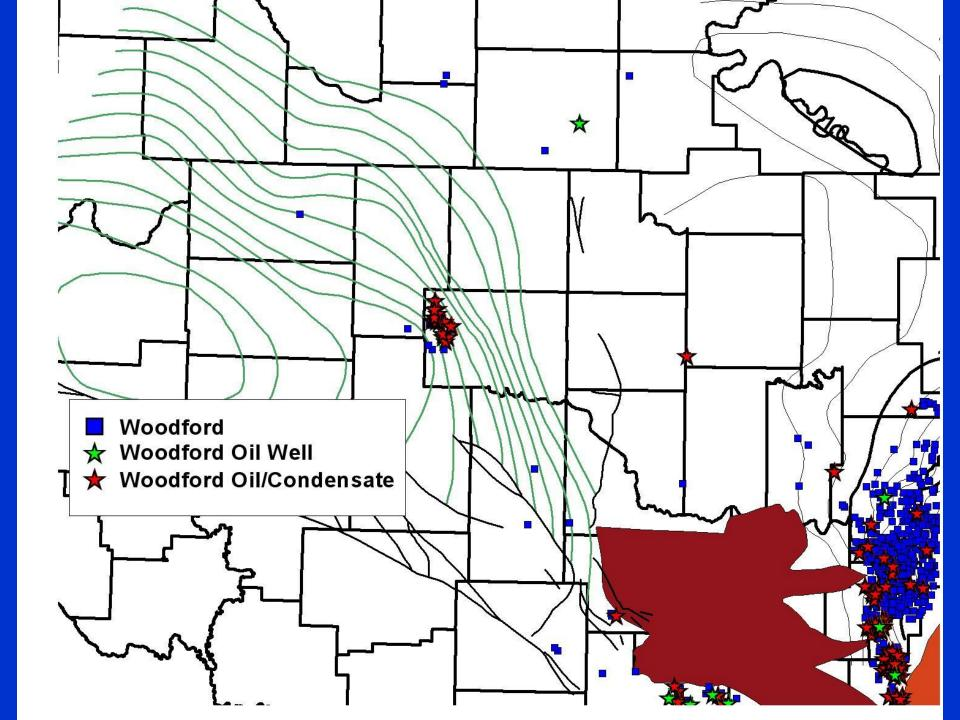


© 2009, IHS Energy Group)









SUMMARY OF WOODFORD GAS SHALE PLAY

- Woodford Shale contains Type II (oil generative) Kerogen with adequate TOC
- >Woodford Shale is silica rich (e.g., fracture-able)
- Main Woodford Shale gas play is in eastern Oklahoma at >1.1% Ro
- Woodford Shale gas play in Anadarko Basin shelf @1.2-1.5% Ro
- Some Woodford Shale gas potential is in southern and northeastern Oklahoma at <1.1% Ro</p>

🐸 Oklahoma Geological Survey - Mozilla Firefox
--

<u>File Edit View History Bookmarks Tools Help</u>

http://www.ogs.ou.edu

Contact

College of Earth and Energy

🔄 Most Visited 📘 Getting Started

Stratigraphic Chart Stratigraphic Guide to Oklaho Boyd <u>Stratigraphic chart, front of chart (pdf)</u> Table of Oklahoma Oil and Gas Reservoirs, b

1989, revised supplement, 1997. (Data files only

Sources of OK Data OGS Oil and Gas Related Publications 🔂 Type Logs Oklahoma Stratigraphic Columns 🔂

Field Discovery Wells (Excel format)

<u>Links</u>

Available Publications

http://www

Latest Headlines

Milestones in the Oklahoma Oil and Gas Indu

For more information, please visit the Oklahoma Geological Survey Web Site

Oklahoma Hydrocarbon Source Rocks and Gas Shales

Map GM28 Map of Oklahoma Oil and Gas Fields, compiled by Margaret R. Burchfield,

References

Presentations & Reports Including October 2008 Gas Shales Workshop Presentations!

Oklahoma Gas Shale Completions Histogram

Oklahoma Gas-Shale Completions Map, 1939-2009

Woodford Shale Gas Well Completions Map, 1939-2008

Woodford Shale Gas Well Completions Map, 2003-2008

Gas Shales Database

Shale Shaker Articles

(reprinted with permission from the Oklahoma City Geological Society)

Oklahoma: The Ultimate Oil Opportunity

*NEW 2008 Drilling Highlights